Revised:

Accepted:



Challenges of Resettlement of Flooding Prone Communities in Abuja Nigeria

Garba Yunana Yusuf^{1*} | Umar Muhammed Idris² | Bamgbade Adebisi Abosede³

ABSTRACT

Flooding is a natural disaster that causes great damage and destruction to life and property; besides the physical consequences and casualties, these events lead to disruption in the activities of the affected communities and the need for resettlement. Often the settlement of these Disaster-prone communities involves considerable challenges. The study was aimed at evaluating the effects of flooding, as well as challenges of resettlement of Lugbe community of Abuja Nigeria which is a flood disaster prone community. A total of 65 questionnaires were used to collect data of respondents and agencies/stakeholders responsible for resettlement. The data was analysed using relative important index (RII) technique because of its advantage of prioritising the variables on their perceived impact. After the data was analysed, the result revealed that Disruption of economic activities and Lack of social services were the most significant effects to resettlement while inadequate resettlement planning and improper financial analysis were the most significant challenges to resettlement. This study is limited to Lugbe community due to inadequacy of funds and security challenges. The implication of this study is to understand the difficulties and obstacles faced in relocating communities that are vulnerable to flooding. Government should therefore set a clear and standardized policy for resettlement of disaster-prone communities. Further study can be carried out on investigating the long term socio-economic and environmental impact of resettlement.

KEYWORDS: Resettlement, Disaster, Challenges, Community.

¹Building Department FUT Minna

²Nigerian Army

³Nile University of Nigeria

Author: Garba Y. Y

Author's Name: Garba YunanaYusuf

Author's E-moil: y.garba@futminna.edu.ng



NJEAS, 2023

1 | INTRODUCTION

Flooding like other natural Disasters are hazards that pose risk on its areas of impact thereby causing disruption of human activities, loss of lives and damages to properties to that specific community (Schulenberg et al., 2014). When flooding disaster occurs, affected communities often time seek help from outside/ nearby communities for survival (Holguin-Veras et al., 2012). According to Ebenezer (2019) flooding prone communities are communities exposed impending with risk/disaster increasing to environmental risks through global change processes such as climate change According to Hino et al., (2017) flooding disaster-prone communities are often faced with great social-economic challenges that sometimes the only solution is resettlement of the affected communities especially when the risk of such disaster is too high, or the cost of building standard buildings able to withstand such disaster is also too high. Resettlement is a process by which a number of homogenous people from one locale come to live together in a different locale (Bertana, 2019). According to Heslin (2018), resettlement enables persons to establish themselves permanently in a new location, with access to habitable resources and services, measures housing, to restore/recover assets, livelihoods, land, and living standards, and to enjoy rights in a non-discriminatory manner.

The settlement of these flooding Disaster prone communities involves considerable challenges which involves difficulty in resettling large communities, unfamiliarity of standard resettlement process by resettlement stakeholders, insufficient planning and lack of available resources (Fakhruddin *et al.*2019). This study focused on the challenges of resettlement flooding disaster community of Lugbe village of Abuja Nigeria which is a flood prone community.

This study therefore, intends to provide answers to the following research questions which include:

What are the Effects of flooding on the community? What are challenges of resettlement of flooding prone community of Lugbe village?

2 | LITERATURE APPRAISAL

2.1 An Overview of Flooding as Community Disaster

Disasters cause great damage and destruction, particularly in extremely dense urban areas; besides the physical consequences and casualties, these events cause functioning disruption of the affected communities and traumatic change of survivors' lifestyle and living conditions (Sadiqi *et al.*, 2016).

The negative effects of disasters which are debilitating and multifaceted, ranging from the destruction of the ecosystem, agricultural activities, infrastructural facilities and amenities, injury, illness, death, inhibition of access to education, health services, comfortable housing, drinking water and sanitation, aggravation of poverty and hunger among others (Mortreux *et al.*2018). According to McAdams & Ferris (2015) Flooding disasters is usually associated with some social, economic and environmental consequences that critically threaten the ecosystem and human existence (Ebenezer 2019).

2.1.1 Flooding as a Type of Disaster

According to Becker & Ferrara (2019) flooding can simply be described as "water where it is not wanted". It can also be conceptualized as a situation that results when a part of the earth surface that is usually dry is inundated and covered with water due to high amount of rainfall or the overflowing of a water body. Furthermore, flooding was expounded by Ujiwal et al. (2019) as a "natural hydrological phenomenon and its occurrence is usually the aftermath of metrological events such as seismic activities, astronomically influenced phenomena (high tides coinciding with occurrence of high rainfall). The effects of floods are always debilitating, though their intensity of human activities, quantum of water and the level of preparedness by the stakeholders.

2.2 Effects of Flooding Disaster in Nigeria

According to Usman (2012), although flooding is not the leading cause of death in Nigeria, it affects and displaces more people than any other natural disaster. Flooding is one of the most devastating natural phenomena in the world claiming lives, destroying properties and displacing many persons (Adeleve & Ayangbile 2016). In Nigeria, the National Emergency Management Agency (NEMA), reported a total of 7.7 million people were affected by flooding in the year 2012, of which 2.1 million were officially registered across the country as internally displaced persons and over 300 people were killed during that period (Ebenezer 2019). The 2012 flood affected about 23 States of the Federation with Abuja inclusive. Nigeria's (2003) agenda 21 document spelt out objectives to combat floods which include providing a master plan for flood control and relief measures for victims; mitigate floods through the relevant land use laws and edicts; improve institutional capacity for flood prediction and public awareness programmes and minimize the impact of floods through the provision and maintenance of appropriate infrastructure (Nabegu, 2014). However, there is little effort by government to systematically

treat risk reduction from floods as an integrated, cross-sectorial objective. Instead, they have dealt with flood risk primarily within the very narrow framework of flood control, improved preparedness, relief and rehabilitation and preparedness capabilities and expose support to affected groups. Thus, flood hazards continue to cause great damage to infrastructure and loss of life.

2.3 Challenges of Resettling Disaster-prone communities

According to Ebenezer (2019) lack of adequate planning, insufficient management capacity and resources to implement resettlement programs are some of the challenges of resettling disaster-prone communities. Similarly, Carrasco et al (2016) identifies inadequate community consultation and engagement in the resettlement process as the main challenges of resettlement. The involvement of the communities in the decision-making during resettlement makes the process acceptability and sustainability (Bertana, 2019). For successful community relocation, measures such as geological studies and vulnerability assessments should be conducted and the issues of community safety, access to economic and livelihood opportunities, proximity to social infrastructure, physical security and safety of the relocation settlement must be adequately considered prior to relocation. (Bilau et al, 2018). High cost of building standard design buildings to resist such disaster and inadequate government funding are some of the fundamental challenges of community resettlement.

3 | RESEARH METHODOLOGY

Quantitative methodology was used for the study which involves the use of questionnaire to collect data on the effects of disaster and challenges of resettling disaster-prone communities. A pilot survey was first conducted within Lugbe east and west to determine some of the effects and challenges of resettlement in the study area. This was important as it provided the researchers with a clearer inside as to how the main survey should be conducted. Disruption of agricultural activities and increase in criminal activity was among the identified effects during the pilot survey which was included in the main survey. A structured questionnaire was design with two sections, section A and section B. Section A, which is the demography of respondents consist of profession of respondents, academic qualification, and years of the respondents as well as the number of flooding disasters they encountered. Sections B on the other hand consist of the effects and challenges

of resettlement in the study area. The target population was residential buildings in Lugbe area of Abuja. Purposive sampling technique was used to select Lugbe community due to its convenience of proximity to the researchers and it being a flooding prone area. Snow ball sampling technique was used for the selection of respondents in which a total of 88 questionnaires were distributed by the researchers by hand. After exhausting all the referrals, a total number of 65 questionnaires which were appropriately completed suitable for the research work were collected. This is so because snow ball sampling technique involves respondents referring the researcher to other respondent who also have similar experience or knowledge on the particular topic. Therefore, a total number of sixty-five respondents constituted the sample size for the study. The sampling frame for the research is residents of the five districts of Lugbe, namely Lugbe south, north, central, west and Lugbe east areas of Abuja and the agencies/stakeholders responsible for resettlement. The data obtained from the respondents was analysed using relative important index (RII) in other to ascertain the prevalence rate of the challenges and effects of flooding on the community.

4 | DATA PRESENTATION AND DISCUSSION OF RESULTS

4.1 Demography of Respondents

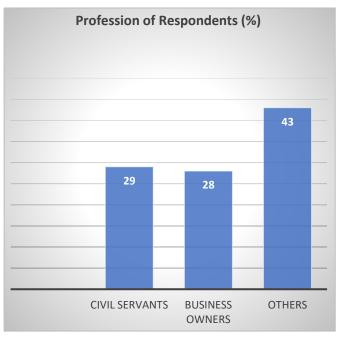


Figure 1: Profession of respondents

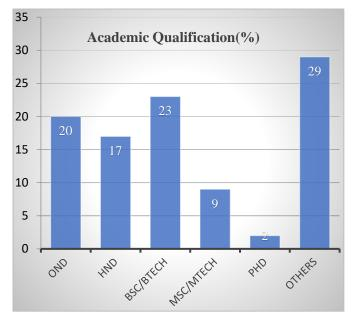


Figure 2: Academic qualification of respondent

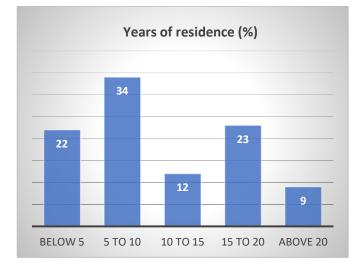


Figure 3: Years of residence

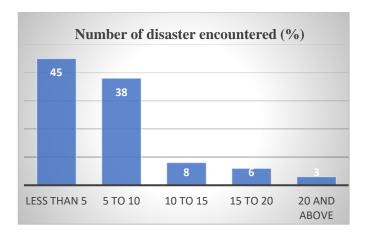


Figure 3: Number of disasters encountered

4.2 Effects of Disaster on the Communities

 Table 4.1: Effects of disaster on the communities

s/no	Effects Disaster on the	RII	Position
	Communities		
1	Increase in criminal	0.91	7th
	activity		
2	Destruction to personal	0.96	3^{rd}
	properties		
3	Aggravation of poverty and	0.96	3^{rd}
	hunger		
4	Lack of social services	0.97	2^{nd}
5	Exposure to disease	0.83	8th
	outbreak		
6	Lack of water and	0.78	9th
	sanitation		
7	Displacement of persons	0.75	10th
8	Disruption of economic	0.98	1st
	activities		
9	Loss of source of income	0.93	5^{th}
10	Disruption of agricultural	0.93	5^{th}
	activities		

Source: Field Survey (2023)

4.3 Challenges of Resettlement Flooding Prone Community of Lugbe Abuja

 Table 4.2: challenges of resettling community prone to disaster in Abuja

s/no	Challenges of resettlement	RII	Position	
1		0.92	4 th	
T	Lack of accountability and	0.92	4	
•	corruption	0.00	1 ct	
2	inadequate resettlement	0.98	1 st	
	planning		a	
3	Unfamiliarity of standard	0.82	9 th	
	resettlement process by			
	resettlement stakeholders			
4	Improper financial	0.97	2^{nd}	
	analysis			
5	Failure to attract vital	0.87	7^{th}	
	materials			
6	lack of technical analysis	0.79	10 th	
7	Insufficient resources to	0.91	5 th	
	implement resettlement			
	programs			
8	Lack community	0.89	6 th	
-	engagement in the	,	-	
	resettlement process			
9	Logistics difficulty in	0.87	7^{th}	
,	resettling large	0.07	,	
	communities			
10	Inadequate government	0.97	2 nd	
10	assistance in resettlement	0.97	2	
	process			
Source: Field Survey (2023)				

4.2 Discussion of Results

From the survey carried out, the respondent ranked "Disruption of economic activities" as the most significant effect of disaster on the community as the flooding hampered the movement of traders to sell goods and provide services, most market stalls were washed away by the flood, also residents could not have markets. to the few available access Displacement of persons" was the least significant effect as the flooding had minimal effect on the accommodation of the residents. On the issue of challenges of resettlement, the respondents ranked "inadequate resettlement planning" as the most significant challenge of resettlement as government resettlement programmes were not adequately utilized to cater for the displaced persons. Also, nonorganisations governmental and other stakeholder efforts were not sufficient to provide the necessary support for the displaced community. Government should therefore set a clear and standardized policy for resettlement of disaster-prone communities.

5 | CONCLUSIONAND RECOMMENDATIONS

5.1 Conclusion

The study on the Challenges of Resettlement of Flooding Prone Communities in Abuja Nigeria revealed that the economic activities in the community of Lugbe was mostly disrupted due to poor accessibility to market resulting in residents having difficulty to access basic needs. Inadequate resettlement planning proved to be the most significant challenge as government resettlement programmes were little and its impact not felt in the community. While on the hand, nongovernmental organisations and other stakeholder efforts were not sufficient to provide the necessary support for the displaced community. This has resulted in making life miserable to the residents of this community.

5.2 Recommendations

Government should therefore set a clear and standardized policy for resettlement of disaster-prone communities this will help in mitigating the challenges faced by disaster community. Government should as a matter of urgency declare flooding an annual national disaster as this will provide early preparation strategies, reduce the response time in accessing flooding areas, as well as providing adequate attention to flooding victims. Acknowledgement: We acknowledge the Almighty God for his faithfulness throughout this study. We also acknowledge the assistance of the stakeholders in the community during this study especially Mohammed, isa, James among others who contributed at key junctions of this study.

Funding Statement: The only source of funding for this study was personal funds no specific grant or funds was received from outside sources.

Author Contributions: Garba Yunana Yusuf carried out the conceptualization and design of the study. Data collection, analysis, interpretation of results, review and approval of the final version of the manuscript was carried out by Umar Muhammed Idris, Bamgbade, A. A and Garba Yunana Yusuf respectively.

Availability of Data and Materials: The authors confirm that the data supporting the findings of this study titled "Challenges of Resettlement of Flooding Prone Communities in Abuja Nigeria". are available within the article [and/or] its supplementary materials.

Conflicts of Interest: Umar Muhammed Idris, Bamgbade, A. A and Garba Yunana Yusuf solely declare that there is no conflict of interest regarding the present study titled "Challenges of Resettlement of Flooding Prone Communities in Abuja Nigeria".

References

- 1. Adeleye B. and Ayangbile O. (2016). Flood Vulnerability: Impending Danger in Sabon-Gari Minna, Niger State, Nigeria. *Ethiopian Journal of Environmental Studies and management*, 35-44 DOI:10.4314/ejesm.v9i1.4.
- Ebenezer, A. E., (2019) Assessment of Conditions for Permanent Relocation of Disaster Vulnerable Communities in Abuja. Unpublish project. Department of Building, Faculty of Environmental Technology, Federal University of Technology Minna, Nigeria.
- Becker S. and Ferrara A. (2019). Consequences of Forced Migration: A Survey of Recent Findings. *Labour Economics*, (59), 1-16 DOI:10.1016/j.labeco.2019.02.007
- Bertana A. (2019). Relocation as an Adaptation to Sea-Level Rise: Valuable Lessons from the Narikoso Village Relocation Project in Fiji. *Case Studies in the Environment*. 3(1) DOI:10. 1525/cse.2018.001701
- 5. Bilau A. A., Witt E. and Lill I. (2018). Practice Framework for the Management of Post-Disaster Housing Reconstruction Programmes. *Sustainability*, 10, 3929. DOI:10.3390/su10113929
- Bilau A. A., Witt E., Malalgoda C., Lill I. and Amaratunga D. (2018). Integrated Measures for Managing Permanent Housing Reconstruction. *Procedia Engineering*, Volume 212, 403-410.

- Campbell J. R., Goldsmith M. and Koshy K. (2007). Community Relocation as an Option for Adaptation to the effects of Climate Variability in Pacific Island Countries (PICs). Asia-Pacific Network for Global Change Research. https://doi.org/10.1007/978-3-319-70703-7_5
- Carrasco S., Ochiai C. and Okazaki K. (2016). Disaster Induced Resettlement: Multi-Stakeholder interactions and Decision Making Following Tropical Storm Washi in Cagayan de Oro, Phillipines. *Procedia - Social and Behavioral Sciences*, 218, 35-49. https://doi.org/10.1016/j.sbspro.2016.04.008
- Dalil M., Mohammad N. H., Yamman U. M., Husaini A. and Mohammed S. L. (2015). An Assessment of Flood Vulnerability on Physical Development Along Drainage Channels in Minna, Niger State, Nigeria. *African Journal of Environmental Science and Technology*, 9(1), 38-46. DOI: 10.5897/AJEST2014.1815
- Drescher C., Baczwaski B., Walters A., Aliena B., Sculenberg S. and Johnson L. (2012). Coping with an Ecological Disaster: The Role of Perceived Meaing in IIfe ad Self Efficacy Following the Gulf Oil Spill. *Ecopsychology*, 4(1), 56-63. DOI: 10.1089/eco.2012.0009
- Fakhruddin B., Reinen-Hamill R. and Robertson R. (2019). Extent and Evaluation of Vulnerability for Disaster Risk Reduction of Urban Nuku'alofa, Tonga. *Progress in Disaster Science*, 2, 100017. DOI: 10.1016/j.pdisas.2019.100017
- 12. Harmon J. and Kyle G. (2016). Community, Family and Leisure Immersion. *Leisure*.
- Helslin A., Deckard N. D., Oakes R., and Montero-Colbert A. (2019). Displacement and Resettlement: Understanding the Role of Climate Change in Contempory Migration. *Loss and Damage from from Climate Change*, 237-258.
- 14. Holguin-Veras J., Jaller M., Van Wassenhove L., Perez N. and Wachtendorf T. (2012). On the Unique Features of Post-Disaster Humanitarian Logistics. *Journal of Operations Management*, 30(7-8), 494-506. https://doi.org/10.1016/j.jom.2012.08.003
- Hosseini S. A., A de la Fuente and Pons O. (2016). Multi-Criteria Decision-Makng Method for Assessing the Sustainabiloy of Post-Disaster Temporary Housing Units Technologies: Acase Study in Bam, 2003. Sustainable Cities and Society, 20, 38-51.

https://doi.org/10.1016/J.SCS.2015.09.012

 McAdams J., and Ferris H. (2015). Planned Relocation in the Context of Climate Change: Unpacking the Legal and Conceptual Issues. *Cambridge Journal of International and Comparative Law*, 4(1), 137-166. DOI:10.7574/cjicl.04.01.137

- 17. McLeman R., and Hunter L. (2010). Migration in the Context of Vulnerability and Adaptation to Climate change: Insights from analogues. *Wiley Interdisciplinary Reviews: Climate Change*, 1(3), 450-461. https://doi.org/10.1002%2Fwcc.51
- Mortreux C., Safra de Campos R., Wadger W., Ghosh T., Das S., Adams H. and Hazra S. (2018). Political Economy of Planned Relocation: A Model of Action and Inaction in Government Responses. *Global Environmental Change*,50,123-132. https://doi.org/10.1016/j.gloenvcha.2018.03.008
- Nabegu A. B. (2014). Analysis of Vulnerability to Flood Disaster in Kano State, Nigeria. *Greener Journal of Physical Sciences*, 4(2), 22-029. doi: 10.1016/j.drugalcdep.2010.05.012
- Orencio P. and Fujii M. (2013). A Localized Disaster-Resilence Index to Assess Coastel Communities Based on an Analytic Hierarchy Process (AHP). *International Journal of Disaster Risk Reduction*, 3, 62-75. https://doi.org/10.1016/j.ijdrr.2012.11.006
- Piggott-McKellar A., McNamara K., Nunn P. and Sekinini S. (2019). Moving People in a Changing Climate : Lessons from Two Case Studies in Fiji. *Social Sciences*, 8, 133. doi:10.3390/socsci8050133
- Sadiqi Z., Trigunaryah B. and Coffey V. (2016). Community Participation in Post-Disaster Reconstruction. Proceedings of the Institution of Civil Engineers - Municipal Engineer, 169(3), 173-186. http://dx.doi.org/10.1680/jmuen.15.00016
- Schulenberg S. E., Drescher C. F. and Baczwaki B. J. (2014). Percieved Meaning and Disaster Mental Health: A Role for Logotherapy in Clinical-Disaster Psychology. *Meaning in Positive and Existential Psychology*, 251-267. https://psycnet.apa.org/doi/10.1007/978-1-4939-0308-5 15
- 24. Ujjwal K. C., Garg S., Hilton J., Aryal J. and Smith N. F. (2019). Cloud Computing in Natural Hazard Modeling Systems: Current Research Trends and Future Directions. *International Journal of Disaster Risk Reduction*, 38, 101-188. http://dx.doi.org/10.1016/j.ijdrr.2019.101188
 Usman I. (2012). A Survey of the Area Vulnerable to Flood and the Mitigation Strategies Adopted by Akare Community, Niger State, Nigeria. A Master Degree Thesis Submitted to the Centre for Disaster Risk Manage3ment and Development Studies, Federal University of Technology, Minna.
- 25. World Population Review. (2019). *Current Population of Abuja*. Retrieved from worldpopulationreview.com:http://worldpopulationr eview.com