

NIGERIAN MINING JOURNAL

ISSN 1117 - 4307

Volume 19 Number 1 November 2021



A Publication of NIGERIAN SOCIETY OF MINING ENGINEERS

NIGERIAN MINING JOURNAL

Volume 19 Number 1 November 2021

Table of Contents

Pages	Title and Author
1 - 6	Characterization of Ngaski Gold Resource by Fire Assay, Cyanidation and Carbon Adsorption Hassan, U. A. Yaro, S. A. Thomas, D. G. Maina, N. S. Asuke, F. and Akindele, U. M.
7 - 18	Lithologic, Petrographic and Geochemical Search for By- passed Gold Mineralization within Mutumdaya Gold Field in Minna outskirts, North-Central Nigeria Unuevho, O. M. Ako, T. A. Unuevho, C. I.,
19 - 28	Beneficiation of Jaruwa Iron Ore for the Production of Super Iron Concentrate Tolu, S. and Salawu A. O. Oyeladun, O. A. W.
29 - 41	Appraisal of Kuru-Jentar Cassiterite using Mathematical Modeling Approach with respect to Certain High Field Strength Elements Akinola A. P. and Komolafe Kayode
42 - 49	Value Addition to Cab Quality Gemstones using Cabochon Aluwong, K. C. Basu, M. M., Akinola, A. P and Amuga, K. G.
50 - 49	Experimental Investigation into the Mechanical Behaviour of a Mine Backfill Material Akinola, A. P. Jacob, A. A. and Joro, J.
74 - 82	Appraising the Optimization of Load-Haul Operations in Open Cast Mining at Dangote Coal Mines, Effeche-Akpali, Benue State, Nigeria Musa, J. O. and Bida, A. D.



NIGERIAN MINING JOURNAL ISSN 1117-4307

Volume 19 Number 1 November 2021

A PUBLICATION OF THE NIGERIAN SOCIETY OF MINING ENGINEERS

Editor-in-Chief A. D. Bida

Publisher

Nigerian Society of Mining Engineers (NSME) NSME Secretariat, Bukuru, P.M.B. 2036, Jos, Plateau State, Nigeria

(c) Nigerian Society of Mining Engineers

All rights preserved. No part of this publication may be reproduced, stored, in a retrieval system or transmitted in any form or by any means without the prior permission of the Nigerian Society of Mining Engineers

Editorial Address

Department of Mineral and Petroleum Resources Eng`g, College of Engineering, Kaduna Polytechnic, P. M. B. 2021, Kaduna.

Tel: 08030495371, 08023636689

Email: nigerianminingjournal@gmail.com

Website: www.nsme.org.ng

NIGERIAN MINING JOURNAL

Editorial Board

Editor - in - Chief Engr. A. D. Bida Department of Mineral and Petroleum Resources Eng`g., College of Engineering, Kaduna Polytechnic, P. M. B. 2021 Kaduna

Editors

B. S. Jatau, Nasarawa State University, Keffi, Nigeria.

E.O.A. Damisa, Kaduna Polytechnic, Kaduna, Nigeria

D. G. Thomas, Ahmadu Bello University, Zaira, NigeriaIdris Ozigis, University of Abuja,

Abuja, Nigeria.

I. S. Amoka, Kaduna Polytechnic, Kaduna, Nigeria

S. A. Yaro, Ahmadu Bello University, Zaira

S. Waziri, Federal of University of Technology, Minna, Nigeria

B. T. Afeni, The Federal University of Technology, Akure, Nigeria

L. K. Salati, Kaduna Polytechnic, Kaduna, Nigeria

O. A. W. Oyeladun, Kaduna Polytechnic, Kaduna, Nigeria

Editorial Advisers

Engr. Musa Nashuni

Engr. Dr. Nuru A. Yakubu, OON

Engr. Goni M. Sheikh

Engr. M. K. Amate

NIGERIAN SOCIETY OF MINING ENGINEERS (NSME)

Council

Executive Members

President	Engr. Prof. B. S. Jatau, FNSME, FNMGS, FNAH		
1 st Vice President	Engr. Dr. U. A. Hassan, FNSME, FNMGS		
2 nd Vice President	Engr. Prof. S. A. Yaro, FNSME		
Secretary – General	Engr. A. U. Ojile, FNSME		
Assistant Secretary	Engr. Prof. D. G. Thomas, FNSME		
Treasurer	Engr. Princess F. Diejomaoh FNSME		
Financial Secretary	Engr. Dr. L. K. Salati		
Publicity Secretary	Engr. O. A. W. Oyeladun		
Social Secretary	Engr. S. A. Agbalajobi		
Auditor	Engr. F. Adigun, FNSME		
Editor – in – Chief	Engr. A. D. Bida, FNSME		

Members - in - Council

Engr. Charles Uka Engr. Apollos Samchi

Engr. Tarfa Dzarma Garba

Engr. Dalhatu Dikko

Engr. Tafa Abubakar Engr. Abdulkadir Usman

Fellows – in – Council

Engr. Jimada Abdulkadir Muhammed, FNSME Engr. Henry T. Abolarinwa, FNSME

Institutional Members in Council

BUA Cement Plc

Lafarge Africa PLC, AshakaCEM



INFORMATION FOR AUTHORS

Scope: NIGERIAN MINING JOURNAL is the technical publication of Nigerian Society of Mining Engineers. The Journal publishes peer-reviewed papers covering various fields of mining, mineral processing and extractive metallurgy. The papers provide in-depth information on research findings from various aspects of actual exploitation of minerals and related engineering practice. Researches based on local technology are particularly welcome.

Manuscripts: Manuscripts submitted for publication must represent original contributions and should not have been proposed for publication elsewhere. The papers should be based on original research, innovations and field experience in mineral exploration, mining, mineral processing, extractive metallurgy and equipment maintenance, relevant to the minerals industry. The manuscript must be prepared preferably in Microsoft Word environment, and should be submitted by email to *nigerianminingjournal@gmail.com*

Abstract: The manuscript must include an abstract summarizing the main aspects of the paper in not more than 200 words. The main results/findings must be stated clearly.

Keywords: A minimum of 5 and maximum of 7 keywords should be included.

Text: Papers should be typewritten with double-line spacing and margins of 25 mm on all sides. Each page should be numbered. The first page should include a concise title of the paper and the author(s) full name(s), affiliation(s) and address(es). In order to maintain consistency, titles such as Mr, Mall, Mrs, Miss, Engr, Dr, Prof, etc., should be avoided, as they frequently change. The author(s) should secure the right of reproduction of any material that has already been published elsewhere.

Units: The S.I. unit is mandatory. However, in isolated accepted cases, authors should insert conversion factors or nomographs for units other than S.I.

Mathematical symbols and formulae: All characters available on a normal typewriter must be typewritten in the text as well as in the equations. Subscripts and superscripts should all be clear. Equations referred to in the text should be placed between parentheses at the right hand margin.

Tables: Each table should be typed on a separate sheet as the authors expect it to appear in print. Tables should carry a brief title on top, and should be numbered and referred to in the text.

Figures: All illustrations should be drawn using black ink, or suitable computer software, on good quality paper. The originals or good quality photographic prints (maximum 210 x 297mm) should be submitted together with the manuscript. Each figure should carry a brief title *under* it. Figures must be referred to in the text with the number clearly written on the back of the photograph or drawing. Lettering of figures should be large enough to ensure clarity of reproduction after reduction.

References: References should be in APA system and must be listed at the end of the article, in alphabetical order of the first author's surname. Citation of papers in the reference list should be as follows:

Books:

Hartman, H.L. & Mutmansky, J.M. (2002). Introductory Mining Engineering (2nd Ed.). New Jersey: John Wiley & Sons.

Journals:

Zimbovsky, I.G., Ivanova, T.A., & Chanturia, V.A. (2015). Complexing collecting agent for selective flotation of chalcopyrite. *Journal of Mining Science*. 51(3), 562-567.

Unpublished work:

Arubisan, A.P. (2013). Amelioration of grain size and its effect on iron ore concentrate in Itakpe, West Central Nigeria. Unpublished M.Tech. Thesis, Federal University of Technology, Minna.

Proceedings:

Oyeladun, O.A.W, Abubakar, S. & Adewuyi, E.A.A. (2012). Application of Igoli mercury-free gold extraction for recovery of Wamba gold. *Proceedings of Nigerian Society of Mining Engineers*, Ilorin, 2012, 67-70.

Assignment of Copyright Ownership: Submission of a manuscript for possible publication in the Nigerian Mining Journal carries with it the understanding that the manuscript has not been published nor is being simultaneously considered for publication elsewhere. On submission of a manuscript, the author(s) agree that the copyright to their articles is assigned to the Nigerian Society of Mining Engineers (NSME) if and when the articles are accepted for publication.

Lithologic, Petrographic and Geochemical Search for Bypassed Gold Mineralization within Mutumdaya Gold Field in Minna outskirts, North-Central Nigeria

Unuevho, O. M.¹, Ako, T. A.², Unuevho, C. I.², Ejepu, S. J.², Akobundu, N. A.², Tahir, A.¹ and Jatau, B. S.³

¹PW Nigeria Ltd, Mining Division, Minna ² Department of Geology, Federal University of Technology, Minna ³ Department of Geology and Mining, Nassarawa State University, Keffi ^{*} Correspondence email: c.unuevho@futminna.edu.ng

Abstract

By wildcat pitting, local artisanal miners established a lode gold mine within Mutumdaya in the Northern Nigerian Massif. The mine is now abandoned after a few years of mining. Wildcat pitting lacks the benefits of geoscientific investigations, and the mines so found remain unassessed discoveries. Some untapped gold mineralization does remain around such mines when abandoned. The mineralization constitutes by-passed gold mineralization. Lode gold mining will continue in Mutumdaya if by-passed gold mineralization is found within vicinity of the abandoned mine. This study identified by-passed gold mineralization prospects in immediate vicinity of the abandoned mine. This was achieved by searching for rocks that share similar lithologic, petrographic and geochemical attributes as rocks within the abandoned mine site. It involved surface lithologic mapping, thin section petrographic analysis, and elemental gold concentration analysis in rock samples, using X-Ray Fluorescence Spectrophotometer. The rock bodies were found to be kyanite schist, amphibole schist, quartz schist, and quartzite intruded by syntectonic biotite granite bodies. The quartz schist attained greenschist metamorphic grade, while kyanite schist and amphibole schist attained amphibolite facies metamorphic grade. The kyanite schist at the abandoned mine site contains 0.058 ppm gold concentration. This is 29 times average crustal gold abundance of 0.0000002 %. Outside the abandoned mine site, kyanite schist and amphibole schist contain 0.066 and 0.021 ppm gold concentration. They are respectively 33 and 11 times gold enriched. Gold was undetected in the quartz schist, quartzite and granite bodies. The kyanite schist outside the abandoned mine site is more enriched in elemental gold than the rock body that constitute gold ore within the mine. Apparently, rock bodies in the amphibolite metamorphic facies status constitute prospects for by-pass lode mineralization within the immediate vicinity of the abandoned gold mine. These prospects are at location 9°40'05"N, 6°48'50" E, and location 9°39'05"N, 6°48'40"E. Abandoned artisanal gold mines in the Northern Nigerian Massif and in other developing economies should be searched for by-pass lode gold mineralization, using integrated geoscientific methods.

Keywords: Wildcat pitting, by-passed gold mineralization, metamorphic facies, elemental gold concentration

INTRODUCTION

Informal artisanal mining dots the stretch of land from Minna through Gwada to Gurmana in North Central Nigeria (Kankara and Darma, 2016). Mutumdaya lies within Latitudes 9°39′30" N to 9°40′12" N and Longitudes 6°48′35" E to 6°49′30" E on this stretch of land, where it constitutes part of the Basement Complex in

the Northern Nigeria Massif (Figure 1). Main lithologic units within the basement complex are polymetamorphic migmatite-gneiss-quartzite complex of Archean to Middle Proterozoic age, Upper Proterozoic metasediments and metaigneous rocks, and Pan African intrusives generally called Older Granites (Woakes et al., 1987).

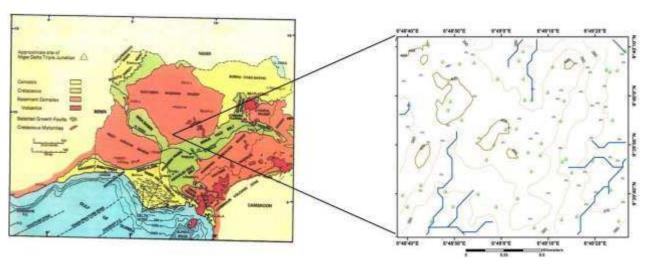


Figure 1: Location of Mutumdaya within Northern Nigerian Massif

According to McCurry (1989), Woakes et al. (1987) and Ajibade et al. (2008), the Archean to Middle Proterozoic rocks achieved high grade metamorphic status (upper amphibolite granulite facies) while the Upper Proterozoic rocks belong to lower metamorphic grade (greenschist to low amphibolite facies). The Upper Proterozoic rocks form N - S trending schist belts. Their lithologic units include banded iron formation, schist, amphibolite and quartzite. The Older Granite intruded the Archean and Upper Proterozoic rocks during the Pan African orogeny (McCurry, 1989; Ajibade et al., 2008; Obaje, 2013). The formation of ore deposits is often linked with hydrothermal fluids that commonly originate from igneous activity (Murphy, 2016; Revuelta, 2018). Thus, metamorphic rocks in the vicinity of igneous intrusives are potential ore deposit bearers. Most of the gold deposits in Minna lies

within the Kushaka Schist Belt and adjoining Pan-African migmatite and granite bodies (Garba, 2002; Ajibade et al., 2008). Mutumdaya gold field is within the Kushaka Schist Belt, and is regionally encompassed by Migmatite-Gneiss Complex, Older Granite and other schist belts (Unuevho, 2018).

Mining of lode gold deposits (gold mineralization within bedrock or weathered detritus) within Mutundaya gold field took place at a mine site located within Latitudes 9°39′50″ N to 9°39′55″ N and Longitudes 6°49′0″ E to 6°50′0″ E (Figure 2). This mine site together with its immediate vicinity constitutes the area studied, and covers a spatial extent of 3.3 km². Local artisanal miners found the mine by wildcat pitting. The approach lacks the benefits of geoscientific investigation, and this places the mine deposit among chance finds of Nwabufo-Ene and Mbonu (1988).



Figure 2: Lode gold mining at Location 9°39'55.3" 6°49'02.4" E



Figure 3: Mutundaya gold mine at location 9°39'55.3"N 6°49'02.4"E, presently in abandoned state

The mine is now abandoned (Figure 3), thereby creating a mining sustainability challenge in Mutundaya. Gold mineralization in mine found by wildcat pitting of artisans are unassessed discoveries. Some untapped gold mineralization does remain in the vicinity of such mines when abandoned. The mineralization constitutes by-passed gold mineralization. The term 'by-passed gold mineralization' is used in parallel sense to the term 'by-passed hydrocarbon deposit' employed in the petroleum industry to describe hydrocarbons trapped in inadvertently undeveloped reservoirs.

Identification of the by-passed gold mineralization will provide an opportunity for sustaining mining in the Mutundaya gold field. Searching for by-passed gold mineralization within immediate vicinity of an abandoned mine site found by wildcat pitting, requires lithologic, petrographic and geochemical characterization of the rocks at the mine site, and searching for immediate vicinity of the site with similar geoscientific attributes. This study pioneers in such rock characterization in Mutundaya gold field, and its objective is to identify by-passed gold mineralization in the mine's immediate vicinity. Establishing a host rock is an essential aspect of mineral prospecting. Gold mining in developing countries is significantly contributed to by artisanal miners, who are sparingly educated youth struggling to eke out livelihood by exploiting solid mineral resources. Like the Mutundaya gold field miners, they search for deposits by wildcat pitting. Consequently, there are chances of leaving behind by -passed mineralization in mine vicinity when the mines are abandoned. Thus the results of this study should be internationally significant in driving prospectors to deploy integrated geosciences techniques to investigate the vicinity of abandoned mines for possible by -passed gold mineralization.

Groves and Forster (1993) recounted that gold mineralization exists in geological settings that vary from sub-greenschist to upper amphibolite facies. They however remarked that at different localities, gold mineralization selectively occurs in lithologic units. This emphasizes that gold prospecting will be more successful at the local scale if metamorphic facies selected for its

mineralization is identified (Sillitoe, 2006; Robert et Eskola (1920) first introduced al., 2007). metamorphic facies concept to differentiate rock associations within regionally metamorphosed terrains, using mineral assemblages that attained equilibrium at similar lithostatic pressure and temperature. Some of his metamorphic facies are greenschist facies and amphibolite facies. Bucher and Grapes (2011) as well as Penchuk (2021) defined metamorphic facies as metamorphic rocks that are genetically related in terms of lithostatic temperature and pressure. Winter (2020) emphasized that the prevalent lithostatic pressure and temperature constrain the mineral assemblage that develops during a metamorphic process. Sahin and Erkan (1999) used the presence of biotite, garnet, staurolite and orthoclase to differentiate metamorphic facies in Central Anatolia massif in Turkey. They associated kyanite and biotite with amphibolite facies. Mibel (2014) grouped quartz, feldspar and muscovite as comparatively universal minerals because they remain stable in wide temperature - pressure conditions, and as such inappropriate for facies definition. He emphasized the use of index minerals which he arranged in metamorphic upgrade direction as chlorite, biotite, garnet, staurolite, kyanite and sillimanite.

Groves and Forster (1993) also recounted that most gold deposits were discovered by combining basic surface geological mapping with either geochemical exploration or geophysical exploration or both. They stressed that many gold mines in Western Australia were discovered by drilling geochemical anomalies. According to Murphy (2016), the Prospector's Dictum is that gold is the best pathfinder for gold. Timkin et al (2016) employed lithochemical surveys to evaluate gold bearing potential in Akimov ore bearing area of Gory Atlas in the Russian Federation. They delineated gold-silver ore within the anomalous geochemical field. Noor et al. (2016) included petrography and X-ray fluorescence in their procedure for ascertaining facies of gold- hosted metamorphic rocks in Rock District of Malukul. Unuevho et al (2018) included lithochemical data, in the form of elemental composition, among the geoscientific data employed in the search for ore deposits in Garatu, North Central Nigeria. They established that spatial concentration of gold was above 900ppm, which far exceed the average crustal concentration (0.0000002%) within a considerable portion of the area.

METHODOLOGY

The first step towards achieving the study's objective was surface lithologic mapping. Lithologies of rock fragments obtained from the mine, and outcropping rock bodies within the mine site vicinity, were first identified in hand specimen, using texture and mafic colour index (MCI). The geographical co-ordinates of locations of the mine site and rock outcrops were obtained using Etrex version of hand held GPS (Geographical Positioning System). Six rock samples that represent the mine rock fragments and outcropping rock bodies within the mine site vicinity, were selected for thin section analysis and whole rock

geochemistry. The six rock samples represent 3.3 km² spatial extent, which is the areal coverage of the studied mine's immediate vicinity. They constitute an average sampling density of about 2 samples per km². This is considered adequate in searching for by-passed gold mineralization within immediate vicinity of a once active gold mine. In thin section, the samples were examined with plane polarized light and cross polarized light of MEIJI manufactured petrographic microscope (N_a-107B model and serial number 000341) to improve on rock identification made in hand specimen. The identified lithologic units were plotted on a topographic base map and the surface geological map was completed on 1:20,000 scale. Metamorphic facies were identified using Figure 4 as a template.

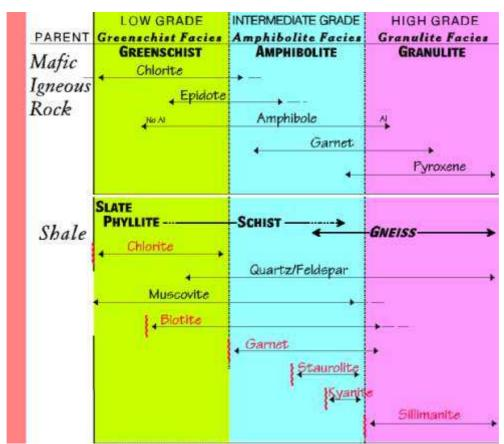


Figure 4: Template for metamorphic facies definition, using index minerals (Fichter, 2000)

Whole rock geochemistry of the representative lithologic samples was investigated at the geochemical laboratory of the Geological Survey Agency of Nigeria, Kaduna, using X- Ray Fluorescence Spectrophotometer, to obtain elemental gold concentration data. Each sample was pulverized and then homogenized in

preparation for the elemental concentration determination.

RESULTS AND DISCUSSION

Figure 5 is a rock fragment dug up from the mine site. Quartz (Q), biotite (B), orthoclase (ORT) and

kyanite (K) were seen in thin section view (Plates 1 and 2) of the sample (Sample 1) for the rock fragment. It was identified as kyanite schist in upper amphibolite metamorphic facies by virtue of

observed schistose texture and presence of kyanite, in conformity with facies template given in Figure 4.




Figure 5: Kyanite schist at Mutumdaya mine pit (9°39'55.3" N; 6°49'0.24" E)

Its photomicrographs under plane polarized light (PPL) and cross polarized light (XPL) are plates 1

and 2 respectively.




Plate 1: Photomicrograph (PPL) M40 for Sample1

Figure 6 is an outcrop at Latitude 9°39'52'N and Longitude 6°49'02"E, in the environs of the mine. Quartz, orthoclase and amphibole were observed in thin section (Plates 3 and 4) of its sample (Sample 2). It was identified as amphibole schist on



Plate 2: Photomicrograph (XPL) M40 for Sample 1

account of its schistosity and dominant amphibole. The outcrop is in the amphibolite facies by virtue of the presence of amphibole, in with the facies template (Figure 4).



Figure 6: Amphibole schist at 9°39'52"N; 6°49'02"E




Plate 3: Photomicrograph (PPL) M40 for Sample 2




Plate 4: Photomicrograph (XPL) M40 for Sample 2

Figure 7 is a rock sample from a very poor exposure at Lat. N9°40'04" and Long E 6°48'50". Minerals observed in its thin section (Plates 5 and 6) are quartz, cummingtonite and kyanite (Sample 3). The

schistose texture and presence of cummingtonite (an amphibole) and kyanite makes it amphibole schist in the amphibolite facies metamorphic grade.



Figure 7: Kyanite schist at 9°40'04"N and 6°48'50"E




Plate 5: Photomicrograph (PPL)M40 for Sample 3

Plate 6: Photomicrograph of sample 3 (XPL) M40

Figure 8 is a quartz schist outcrop at Latitude N 9°39 50.9 and Longitude E6°49 3.7. Photomicrographs (Plates 7 and 8) of a vein filling (Sample 4) in the schistose outcrop shows the

presence of quartz, biotite and orthoclase. The combination of quartz, biotite and orthoclase places this rock in the upper greenschist facies, in confornity with the facies template in Figure 4.



Figure 8: Quartz schist outcrop at N9°39'50.9"49'3.7"E




Plate 8: Photomicrograph of sample 4 (XPL) M40




Plate 7: Photomicrograph (PPL) M40 for Sample 4

Figure 9 is quartzite outcrop at Lat. 9°40 01.4 N and Long 6°49 15.1 E.



Figure 9: Quarztite outcrop at Latitude N9°40′01.4″; Longitude E6°49′15.1″

The quartzite body is unferruginised, unlike most quartzite bodies in Minna and environs.

Both the schist and quartzite outcrops were intruded by medium to coarse grained biotite

granite (Figure 10). The granite body is slightly foliated and therefore identified as syntectonic biotite granite.



Figure 10: Granite body at Latitude N9°40' 03.3" and Longitude E6°49'12.9" Photomicrograph of the thin section from the granite sample – Sample 5 (Plates 9 and 10) - shows quartz, biotite and orthoclase.




Plate 9: Photomicrograph of granite (PPL) M40 (Sample 5)




Plate 10: Photomicrograph of granite (XPL) M40

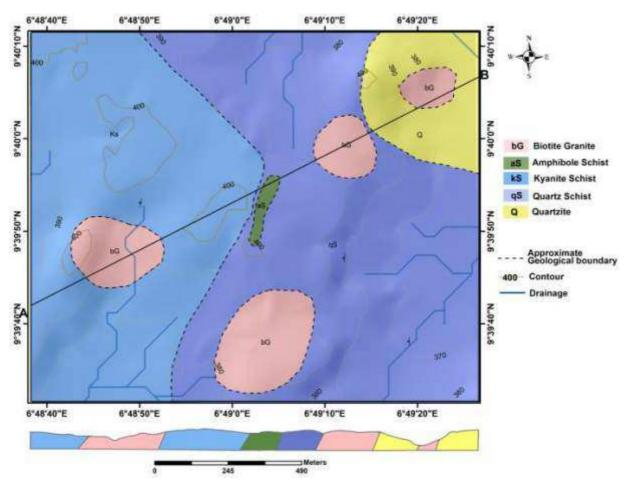


Figure 11 is the geological map produced from the lithological units.

Figure 11: Geological map of Mutumdaya

Results of the X-Ray Fluorescence spectrophotometer analysis for gold

concentration (in ppm) in the lithologic samples are presented in Table 1.

Table 1: Trace Element Concentration	in ppm) of some lithologic samples

SAMPLE	LATITUDE	LONGITUDE	Au	ROCK TYPE
1	9° 39'55.3"N	6° 49'0.24"E	0.058	KYANITE SCHIST
2	9° 39'05"N	6° 48'40"E	0.021	AMPHIBOLE SCHIST
3	9° 40'05"N	6° 48'50"E	0.066	KYANITE SCHIST
4	9° 39'50.9"N	6° 49'3.7"E	ND	UPPER GREENSCHIST FACIES SCHIST
5	9° 40'01.4"N	6° 49'15.1"E	ND	QUARZITE
6	9° 40'03.3"N	6° 49'12.9"E	ND	GRANITE

ND means Not Detected

The S1 sample is a kyanite schist fragment obtained from the exhausted mine site. The kyanite content places the schist in upper amphibolite facies metamorphic grade. Its elemental Au concentration is 0.058 ppm. This gives a gold enrichment factor of 29 when divided by an average crustal abundance of gold (0.0000002%).

Rock sample S3 is from a schist outcrop at Latitude N9° 40'04" and Longitude E6° 48'50". The elemental Au concentration obtained for this sample is 0.066 ppm. Gold is 33 times enriched in this schist than its average crustal composition. Its enrichment factor (33) is higher than the enrichment factor (29) that characterise the rock fragment from the

exhausted mines. Like rock fragments from the exhausted mine site, the S3 rock sample contains kyanite and thus is in upper amphibolite facies metamorphic grade. Elemental gold concentration is 0.032 ppm for the amphibole schist (sample 2) at Latitude N9° 39'52" and Longitude E6° 40'02". Gold is 15 times enriched in this rock body, which is also in the amphibolite facies. Thus all rock bodies in the amphibolite metamorphic facies status constitute prospects for by-pass lode gold mineralization within the immediate vicinity of the abandoned gold mine. Lode gold mineralization

hosted in amphibolite facies have been reported by some workers, among whom are Ridley et al.(1998), Simard et al.(2013), and Kalinin et al.(2019). Gold was undetected in the schist outcrop in upper greenschist facies, as well as in the quartzite and granite rock bodies. Since gold is the best pathfinder for gold (Murphy, 2016), the quartzite, granite and upper greenschist facies schist in Mutundaya are barren of gold mineralization. Figure 12 shows positions of the abandoned gold mine and proposed new gold mine for by-passed gold mineralization in Mutundaya.

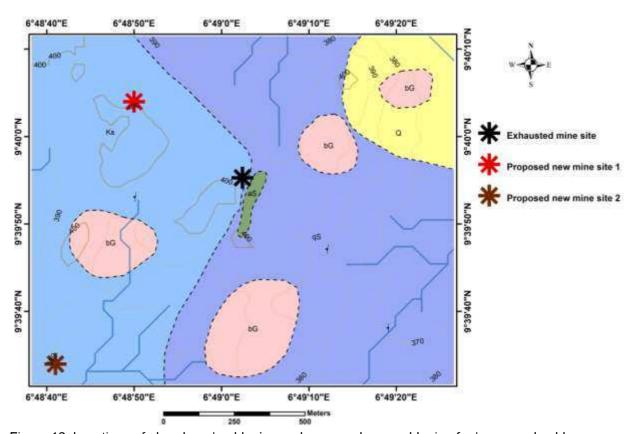


Figure 12: Locations of abandoned gold mine and proposed new gold mine for by-passed gold mineralization in Mutundaya

CONCLUSION

Textural and mafic colour index analysis of rock samples in hand specimen, as well as thin section petrographic analysis revealed the rock bodies within the mine and its immediate vicinity to be kyanite schist, amphibole schist, quartz schist, unferruginized quartzite and syntectonic biotite granite. Observed field relationship showed that the syntectonic biotite granite intruded the schist bodies and the quartzite. By virtue of kyanite being an index mineral, the kyanite schist achieved

amphibolite metamorphic facies status. The presence of orthoclase and amphibole in the amphibole schist revealed that the schist attained the upper greenschist facies status. Elemental gold concentration varies from 0.032 to 0.066 ppm in the amphibolite facies schist, and is higher than the elemental gold concentration of 0.055 ppm in the mine rock body at some locations. The gold enrichment in these schist bodies ranges from 15 to 33 times higher than the average crustal elemental gold concentration. The schist in amphibolite facies

metamorphic grade constitutes by-passed lode gold mineralization bodies within the immediate vicinity of the abandoned gold mine. It is recommended that all abandoned gold mines once operated by artisanal miners should be explored for by-passed gold deposits in the vicinity of the mines, in the Northern Nigerian Massif and in countries with significant artisanal mining, using integrated geoscientific methods.

REFERENCES

- Ajibade, A.C., Anyanwu, N.P.C., Okoro, A.U. and Nwajide, C.S. (2008). The geology of Minna Area, Geological Survey Agency of Nigeria, Madol Press, Abuja112p.
- Al-Sayid, K.Z. (2019). Geological and geochemical techniques.
- Bucher, K. and Grapes, R. (2011). Petrogenesis of metamorphic rocks, 8th Edition, Springer-Verlag, Berlin, 419p.
- Eskola, P. (1920). The mineral facies of rocks. Norsk. Geol. Tidsskr.6(1922), 143 194
- Fichter, L.S. (2000). Barrovian metamorphism and metamorphic grade. Jmu geology.
- Csmgeo.csm.jmu.edu/geollab/fichter/metarx/barr ovian.htl
- Garba, I. (2002). Late PanAfrican tectonics and origin of gold mineralization and rare- metal pegmatites in Kushaka Schist Belt, Northwestern Nigeria. J. Mining and Geology, v.8, 1-12.
- Groves, D.I. and Foster, K.P. (1991). Archean lode gold deposits. In: Gold metallogeny and exploration. Springer, Boston. https://doi.org/10.1007/979-1-14613-0497-5-3
- Haldar, S. (2018). Mineral Exploration, 2nd Edition, Elsevier, 370p.
- Kalinin, A.A., Kazanov, O.V., Bezrukov, V.I. and Prokofiev, V. Yu. (2019). Minerals, 9(3), https://doi.org/10.3390/min9030137
- Kankara, I. and Darma, M.R. (2016). A review of gold metallogeny in Nigeria. International Journal of Research in Chemical, Metallurgical and Civil Engineering, 3(2), 49-57.
- Mc Curry, P. (1989). A general review of the Geology of the Precambrian to Lower

- Paleozoic rocks of Northern Nigeria.In: Geology of Nigeria. Ed. Kogbe, C.A., 2nd Ed., pp13-37.
- Mibel, G. (2014). Introduction to types and classification of rocks. Short Course IX on Exploration for Geothermal Resources. UNU GTP and Kengen, Kenya
- Murphy, M.E. (2016). The trace element chemistry of arsenopyrite and its potential use as an indicator mineral for gold deposit exploration in Australia. PhD thesis unpublished. The University of Western Australia, 357p.
- Noor, M., Tonggirch, A. and Mulana, A. (2016). Type of gold hydrothermal deposits in Metamorphic Rock District, Buru Province, Malukul. International Journal of Engineering, 3, 39–45.
- Nwabufo-Ene, K.E. and Mbonu, W,C. (1988). The metasedimentary belts of the Nigerian Basement Complex Facts, Fallacies and new Frontiers. In: Precambrian Geology of Nigeria. Eds: Oluyide, P.O., Mbonu, W.C., Ogezi, A.E., Egbuniwe, I.G., Ajibade, A.C., Umeji, A.C., pp 35-65.
- Obaje, N.G. (2013). Updates on the geology and mineral resources of Nigeria. Onaivi printing and publishing Co, Abuja, 213 p.
- Panchuk, K. (2021). Physical Geology. First University of Saskatchewan Edition
- Revuelta ,M.B. (2018). Mineral Resources, Springer Nature, Switzerland, 641p
- Ridley, J., Groves, D.I. and Knight, J. H. (1998). Dold deposits in Amphibolite and Granulite Facies Terranes of Archean Yilgam Craton, western Australia: Evidence and implications of synmetamorphism mineralization. Doi:https//doi.org/10.5382/Rev/11.12
- Robert, F., Brommeckar, R., Bourne, B.T., Dobak, P.T.,McEwan, C.T., Rowe, R.R. and Zhou, X. (2017). Models and Exploration models for major Gold Deposit Types. In: Proceedings of Exploration 07: Fifth Decennial International Conference in Mineral Exploration. Eds: Mikerett, B., 6991-711.
- Sahin, M.B. and Erkan, Y. (1999). Nineral Res Expl., 121, 83-100
- Sillitoe, R.H. and Thompson, J.F.H. (2006). Changes in Exploration Practice: consequences for discovery. Society of Economic Geologists Special Publication 12,

193-219.

- Timkin, T., Voroshilov, V., Yanchenko, T. (2016). IOP conference: Earth Enviroon.Sci
- 430120B. Geology, geochemistry and gold-ore potential assessment within Akinmov orebearing zone, the Altai territory, Russia.
- Unuevho, O.M. (2018). Geology and Geochemistry of Rocks around Mutundaya Gold Mine, Sheet 164SW, North- Central Nigeria. Unpublished BTech Geology Thesis, Federal University of Technology, Minna, Nigeria, 51p.
- Unuevho, C.I., Oragba, F.U., Umar, B.S., Oduleke. R.B., Saliu, S., & Udensi, E.E (2018).

- Geological, Geochemical, and Geoelectrical Prospecting for Ore Mineral Resources in Garatu, North- Central Nigeria. *International Journal of Geology and Earth Sciences*, 4(1),30-44.
- Winter, J.D. (2020). Metamorphic Grades, Zones, Facies and Facies Series: in principles of
- Igneous and metamorphic petrology. IUGS SCRM: https/:www.bjs.ac.uk/scmr/home.html
- Woakes, M., Rahaman, M.A. and Ajibade, A.C. (1987). Some metallogenetic features of the Nigerian Basement Complex. Journal of African Earth Science, 16(5), 655-664.