

NIGERIA JOURNAL OF ENGINEERING AND APPLIED SCIENCES (NJEAS)

VOLUME 6, NO. 2 - 2019

ISSN: 2465 - 7425



NIGERIA JOURNAL OF ENGINEERING AND APPLIED SCIENCES (NJEAS)

Nigeria Journal of Engineering and Applied Sciences - NJEAS (ISSN:2465-7425) is a peer reviewed research journal jointly published by School of Infrastructure, Process Engineering and Technology and School of Electrical Engineering and Technology, Federal University of Technology, Minna, Nigeria. The journal covers all engineering and science disciplines and aims to publish high quality theoretical and applied papers that will be important contributions to the literature. We welcome submissions in the journal's standard format in MS-Word file through our email.

EDITORIAL BOARD MEMBERS

Prof. K.R. Onifade	_	Editor In Chief
Engr. Prof. A.A. Amadi	_	Managing Editor
Engr. Dr. O.M. Olaniyi	_	Assistant Managing Editor
Ms V. Danladi	_	Secretary
Engr. Dr. J.O. Abu	_	Member
Engr. Prof. (Mrs) Z.D. Osunde	_	Member
Engr. Prof. M. Nwohu	_	Member
Prof. J.O. Okafor	_	Member
Prof. A.M. Aibinu	_	Member
Engr. Prof. M. Abdullahi	_	Member
Engr. Prof. A.S. Kovo	_	Member
Engr. Prof. A.S. Abdulrahman	_	Member
Engr. Prof. J. Tsado	_	Member
Engr. Dr. S.A. Lawal	_	Member
Engr. Dr. P. Adeoye	_	Member
Mr. B.M. Enagi	—	Member

EDITORIAL ADVISERS

Dr. E. Mudiare Prof. Mrs S.N. Zubairu Prof. G.D. Momoh

PUBLISHED BY:

School of Infrastructure, Process Engineering and Technology and School of Electrical Engineering and Technology, Federal University of Technology, Minna – Nigeria.

ALL CORRESPONDENCES TO:

Editor - in – Chief

Nigeria Journal of Engineering and Applied Sciences (NJEAS) Federal University of Technology, P.M.B 65, Minna – Nigeria E-mail: njeas@futminna.edu.ng, Website: njeas.futminna.edu.ng

CONTENTS

Editorial Committee Content	i ii
Development and Performance Evaluation of a Baobab (Adansonia digitata L.) Seed Decorticator	1 11
Ola, F. A.; Ibrahim, S. O.; Sanusi, B. A.; Saleh, A. & Akande, F. B.	1 - 11
Processing Parameter Influence on the Mechanical Properties of Cast 7xxx Zinc-Modified Aluminium-Magnesium Alloy	
Sekunowo, O. I.; Bolasodun, B. O. & Okpara, J.	12 - 19
Effect of Kaolin-based Zeolite and Cement on Physical Properties of Compacted Laterite Soil	
James, O.; Sadiku, S.; Amadi, A. A. & Kovo, A.	20 - 28
Resource Assessment and Feasibility Study of River Oshin, Oro, Nigeria for Hydrokinetic Power Potential	
Fagbenro, Oluwakemi Kehinde & Okewale, Oluwambo E.	29 - 37
Modelling of Groundwater Recharge of Otukpo Using Modified Soil	
Moisture Balance Methodology Adesiji, A. R.; Adaudu, I. I.; Musa, J. J.; Gbadebo, A, O.; Asogwa, E. O. & Mangey, J. A.	38 - 46
Smart Bus Route Monitoring System for Federal University of Technology, Minna, Niger State	
David, M.; Zubair, S.; Adejo, A. O.; Hamza, F.; Mamud, M. O. and Ebune E.	47 - 56
Evaluation of Groundwater Vulnerability to Pollution using Drastic-Based Fuzzy Logic System's Strategy for Selected Sites in Bwari Area Council,	
Federal Capital Territory, Nigeria Otache, M. Y.; Adeoye, P. A.; Kuti, I. A. & Shaibu, R.	57 - 69
Review on Hierarchical Zeolite Beta from Kaolin: Synthesis Methods and Applications <i>Safiyanu, R. S.; Babashehu, A. S.; Afolabi, E. A.; Kovo, A. S. & Abdulkareem, A. S.</i>	70 - 81
Paleoclimatic Reconstruction of Middle to Late Miocene Strata Evidenced from Palynological Study of Ida-4 Well, Eastern Niger Delta, Nigeria <i>Chukwuma-Orji, J. N.</i>	82 - 93
- ··· ··· ··· - ··· - ···	
Air Quality Sampling and Dispersion Model around a Power Generating Plant <i>Fagbenro, Oluwakemi Kehinde & Adediji, Victor Adebowale</i>	94 - 106

Chukwuma-Orji, J. N.

Department of Geology, Federal University of Technology, Minna, Nigeria. E-mail: jacinta@futminna.edu.ng

Abstract

This study presents the results of a paleoclimatic study on ditch cutting samples within the interval of 2179 – 3523 m from Ida-4 well, Eastern Niger Delta Basin. The aim is to identify the different species of palynomorphs present in the samples for the reconstruction/recognition of climatic changes during the middle to late Miocene epoch. The acid technique of sample preparation for palynomorphs recovery was used. Diverse and moderately rich pollen and spores were recovered. The biostratigraphic age control of the studied interval was identified based on the first and last downhole occurrences of *Multiareolites formosus, Peregrinipollis nigericus* and *Crassoretitriletes vanraadshoveni, Verrutricolporites rotundiporus, Racemonocolpites hians* and *Magnastriatites howardi* which are diagnostic of middle to late Miocene. The method of grouping the recovered palynomorphs into palyno-ecological groups was adopted for the paleoclimatic reconstruction. Intervals of temperate, wet and dry climatic zones were delineated from recurrent/fluctuation of the recovered palynomorphs sequences (palyno-ecological groups) at the different depth intervals. The delineated climatic zones are indications of vegetation, climate and sea level change during the Miocene.

Keywords: Ida-4 well, Miocene, Niger Delta Basin, Paleoclimate, Palynology.

Introduction

Pollens and spores are excellent tools for interpreting paleoclimate variations since the world's climatic zones are closely reflected by the distribution of vegetation types. The reconstruction of paleoclimate is one of the goals of palynological research which entails the study of periodic changes climate in over geological period. Sowunmi (1987) stated that the flora of an area provides a good reflection of the major climatic regime of that area. Consequently, reconstruction of past climates and environments are achievable through the study of fossil plants and the reconstruction of past climates and environments is based on the understanding of current distributions of nearest living relatives of fossil taxa (Mosbrugger and Utescher, 1997). The approach assumes that modern climatic distributions of extant species mirror that of their co-generics in earlier geological epochs (Ghazoul, 2012; Adebayo and Ojo, 2014). The abundance and variations of climate-sensitive taxa including mangrove and savannah affiliated pollen and spore

types Acrostichumsporites, *Psilatricolporites* crassus, *Zonocostites* ramonae and Graminidites annulatus representing the mangrove and savannah vegetation cover indicate a complex interplay between periods of wetter and drier climates (Bankole et al., 2014). Climatic factors have more direct influence on the rainforest and savannah (hinterland) taxa and less effect on the mangrove and freshwater swamp taxa. The mangrove and freshwater swamp taxa are directly influenced bv sea-level fluctuations. of The concept the palynological cycle was proposed by Van der Hammen (1957). The use of palynofloral signals to decipher sea level, climate and system tracts were introduced in the Niger Delta Basin by Poumot (1989). Rull (2002) related the cyclic character in the palynological record to astronomically driven climatic cycles. Ogbahon et al. (2019) used the abundant occurrence of pollen and spores typical of low land rain forest in the palynological assemblage to indicate that the studied segment of GBO-04 well was deposited in

tropical paleoclimatic conditions. The distribution pattern of *Monoporites* annulatus (Poaceae) and *Zonocostites* ramonae (Rhizophora) suggested cyclical fluctuations of paleoclimate between wetter and drier phases (Ogbahon, 2019). Itiowe and Lucas (2020) used the dominance of Zonocostites ramonae over Monoporites annulatus, to show that the sediments penetrated by Ash-3 well in the greater Ughelli Depobelt, Niger Delta Basin were deposited in a predominantly humid climate, cooler and wetter climatic condition.

Location of the studied well and Geology of the Niger Delta Basin

The Niger Delta Basin is located between latitudes 4° and 6°N and longitudes 3° and 9°E in Southern Nigeria. IDA-4 well is situated at 4.82°N and 6.86°E in the Coastal Swamp Depobelt of the Eastern Niger Delta Basin (Fig. 1). The Niger Delta Basin is located in the Gulf of Guinea, on the West African continental margin. The basin contains Cenozoic marine to fluvial deposits overlying oceanic crust and fragments of the African continental crust (Doust and Omatsola, 1990; Ojo and Adebayo, 2012). The lithology or sedimentary deposit of the Niger Delta Basin ranges from the facies of the first major Cenozoic transgression to the depositional products of the present day, as well as materials eroded from subsurface and outcropping formations. The Delta began developing in the Paleocene. From the Eocene to the present, the delta has prograded southwest ward forming depobelts, each depobelt represent the most active portion of the delta at each development stage of (Doust and Omatsola, 1990; Ojo and Adebayo, 2012).

The sedimentary sequence of the basin consists in ascending order of three diachronous formations, namely: Akata (marine beds), Agbada (transitional sandshale beds) and Benin (continental sediments) formations. These formations together form overall thick. an progradational passive-margin wedge (Short and Stauble, 1967; Ola and Adewale, 2014). The lithofacies equivalent of these subsurface formations on the surface are: the Imo, Ameki, Ogwashi-Asaba and Benin formations (Table 1). The Akata Formation consists of prodelta and open marine dark grey shale with lenses of siltstone and sandstone. Some sand beds considered to be of continental slope channel fill and turbidite are present (Weber and Daukoru, 1975). An estimated maximum thickness of the Akata Formation is in the range of 600 m to probably greater than 6000 m in the northern part of the delta where the formation has been drilled through into the Cretaceous (Weber and Daukoru, 1975; Avbovbo, 1978; Durugbo and Uzodimma, 2013). The age of the Akata Formation ranges from Paleocene in the proximal parts of the delta to Recent in the distal offshore.

The Agbada Formation consists of cyclic coarsening-upward regressive sequences composed of shales, siltstones, and sandstones units of delta front and lower delta plain deposits (Weber, 1971). The Agbada Formation has been described as paralic (cyclic) lithofacies sequence of marine and fluvial deposits consisting of alternation of sand/sandstone shale/mudstone units (Bankole et al., 2014). The thickness of the Agbada Formation is highly variable (from 300 m up to about 4500 m). The oldest deposits of the Agbada Formation are of Eocene age in the north and are presently being deposited in the nearshore shelf domain.

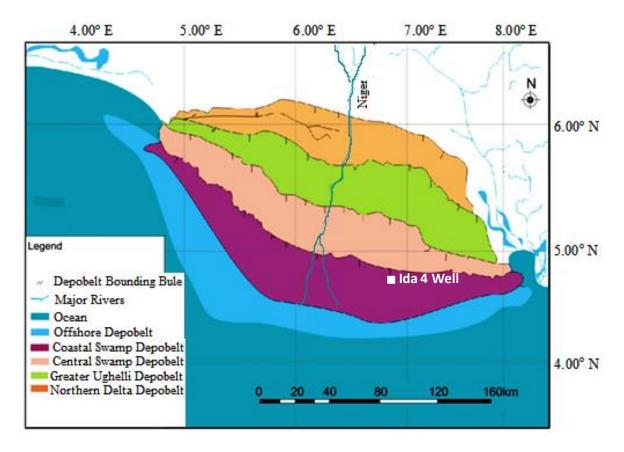


Fig. 1: Location of the studied well on the Niger Delta Basin. (Modified after Okosun and Osterloff, 2014).

Table 1: Formations of the Niger Delta Basin (Modified after Whiteman, 1982; Oboh-Ikuenobe et al., 2005)

SUBSURFACE FORMATIONS		SURFACE FORMATIONS (OUTCROPS)		
Formation	Age Span	Formation	Age Span	
Benin	Oligocene - Recent	Benin	Oligocene - Plio/Pleistocene	
Agbada	Eocene – Recent	Ogwashi-Asaba Ameki	Eocene - Miocene Eocene	
Akata	Paleocene - Recent	Imo Shale	Paleocene - Late Eocene	

The Benin Formation consists predominantly of cross-bedded, coarse, pebbly continental sands, with clay lenses and lignites. Marine shale breaks have been identified within the formation. The bulk of the sediments were deposited in the upper delta plain as freshwater, backswamp, and meander belt facies and lower flood (delta) plain setting (Whiteman, 1982). Short and Stauble (1967) designated a type section for the Benin Formation in Elele-1. The Benin

Formation first occurs in Oligocene times in the northern delta sector (Reijers et al., 1996). The Benin Formation is up to 2,000 m thick in the central onshore part of the delta and thins towards the delta margins Reijers (Bustin, 1988). (2011)has proposed elevation of the Benin, Agbada and Akata lithostratigraphic units classified as formations to group level.

The Imo Formation consists mainly of dark gray to bluish gray shales, with

occasional admixtures of clay, ironstone, thin sandstone bands with lenses of coal, bituminous sand. and limestone intercalations in some places (Whiteman, 1982). The Sandstone member of the Imo Formation consists of the Ebenebe, Umuna and Igbakwu sandstone members (Okeke and Umeji, 2016). The Ameki Formation is predominantly alternating shale, sandy shale, clayey sandstone, and fine-grained fossiliferous sandstone with thin limestone bands (Arua, 1986; Oboh-Ikuenobe et al., 2005). The age of the formation has been considered to be Eocene (Reyment, 1965). Ogwashi-Asaba Formation The is composed of alternating cross bedded sandstones, carbonaceous black shales, lignite seams and coal. Reyment (1965) suggested that Ogwashi-asaba Formation is of Oligocene to Miocene age. However, palynological study by Jan du Che'ne et al. (1978) revealed Middle Eocene age for the basal part. The Ameki Formation and Ogwashi-Asaba Formation the are correlative with the subsurface Agbada Formation. Exposures of Ogwashi Formation are only along stream channels and quarries (Okeke and Umeji, 2016).

Methods

Fifty sandy shale and shaly ditch cutting samples within the interval of 2179 – 3523 m, from Ida 4 well were subjected to palynological analysis. Sample preparation and analysis were carried out at Crystal Age Laboratory Nigeria Limited, Ikorodu, Lagos State, Nigeria.

The laboratory techniques of digesting samples in hydrochloric and hydrofluoric acids for silicates and carbonates removal were followed to process the samples for recovery of palynomorphs. Twenty-five grams of each sample was weighed, poured into well labelled plastic cups and arranged in a fume cupboard. Each sample was digested for 35 minutes in 40% hydrochloric acid for removal of carbonate and 24 hours in 40% hydrofluoric acid for removal of silicate. Sieving was done using brason sonifier to filter away any remaining inorganic matter (silicates, clay, mud) and heavy minerals and to concentrate organic matters present in the sample. Controlled oxidation was given to the sieved residue using concentrated nitric acid (HNO₃). The residue was stained with Safranin O, before being mounted on glass slides and analyzed with the aid of Olympus CH30 binocular light transmitted microscope. Identification of palynomorphs was done by comparing observed forms under the microscope with palynological albums and published works of previous researchers (Germeraad et al., 1968; Ige, 2009; Ige et al., 2011; Ajaegwu et al., 2012; Bankole, 2010; Durugbo and Aroyewun, 2012).

The approach of grouping the recovered palynomorphs into palyno-ecological groups based on the present-day natural distribution of their modern relatives was adopted for the paleoclimatic reconstruction (Sowunmi, 1981; Ige, 2011). The recovered palynomorphs were grouped into savannah, montane, freshwater swamp, rainforest swamp and mangrove swamp taxa.

Results and Discussion

The result of the palynological analysis is presented in the Table 2, with the recovered palynomorphs being recorded their palyno-ecological according to groupings. The table shows that the stratigraphic distribution of the palynomorphs varies considerably from one depth to another. The recovered palynomorphs moderately are rich, diverse, and well preserved at almost all the depth intervals (Table 2). The palynofloral assemblages were dominated by pollen and spores. The poorly preserved forms are recorded as indeterminate.

The spores recorded include the species of *Laevigatosporites*, *Verrucatosporites*, *Aletisporites*, *Cyperaceaepollis*, *Pteris*, *Crassoretitriletes*, *Acrostichum* and *Magnastriatites*.

Savana Taxa	Montane	Rainforest Taxa	Fresh water swamp Taxa	Mangrove Taxa	Others
2 Sample depth (meters)/Taxa Pteris sp. Cyperaceaepollis sp Coryus sp. Namulipollis neogericus Podocarpus milanjianuus Retibrevitricolporites protrudence Chenophodipollis sp. Fungal spores Total Savana Taxa	Praedapollis flexibilis Alnipollenites verus Aletisporites Podocarpidites sp. Monoporites amulatus Total Montane Taxa	Elaies guineensis Pachydermites diederixi Peregrinipollis nigericus Sapotacea Total Rainforest Taxa	Striatricolporites catatumbus Vernurcolporites totundiporus Gemmamonoporites sp. Magnestriatites howardi Rateonorocolpites hians Retricolporites sp. Canthium sp. Multiarreolites formosus Arecipites Crassoretitriletes vanraadshooveni Laevigatosporites sp. Botryococcus brauni Verrucatosporites sp. Total freshwater swamp taxa	Zonocostites ramonae Psiltricolporites crassus Acrostichum aureum Prosuperites cursus Total mangrove Taxa	Pollen indeterninate Retitricolporites sp. Lycopodium sp. S. myosurus
$\begin{array}{cccccccccccccccccccccccccccccccccccc$	$ \begin{array}{cccccccccccccccccccccccccccccccccccc$	$\begin{array}{cccccccccccccccccccccccccccccccccccc$	$ \begin{array}{cccccccccccccccccccccccccccccccccccc$	$\begin{array}{cccccccccccccccccccccccccccccccccccc$	

Table 2: Palyno-ecological Groups of Palynomorphs from Ida-4 well

The pollen taxa recovered are: **Zonocostites** ramonae, *Monoporites* annulatus. **Racemonocolpites** hians. **Praedapollis** flexibilis, *Striatricolpites* catatumbus, *Retibrevitricolporites* protudens, *Pachydermites* diederixi, *Psilatricoloporites* crasssus, *Retitricolporites* irregularis, Peregrinipollis nigericus, *Gemamonocolpites* **Multiareolites** sp., formosus, Verrutricolporites rotundiporus, Nummulipollis neogericus, Canthium sp., Alnipollinites Corvius sp., verus, Podocarpidites sp. and Retitricolporites sp. The algal cysts of Botryococcus braunii were recorded. Some of these forms are illustrated in photomicrographs plate I.

The biostratigraphic age control of the study section was identified based on the First or Last Downhole Occurrence (LDO) of the recovered diagnostic marker species such as *Verrutricolporites rotundiporus*, *Racemonocolpites hians*, and *Magnastriatites howardi*.

Retibrevitricolporites protrudens, and Racemonocolpites hians are diagnostic of Middle Miocene (Morley, 1997; Bankole et al., 2014; Ola and Adewale, 2014; Adojoh et al., 2015). Last Downhole Occurrence (LDO) of Multiareolites formosus, Peregrinipollis nigericus and *Crassoretitriletes* vanraadshoveni are diagnostic of Late Miocene (Morley and Richard, 1993; Morley, 1997; Olayiwola and Bamford, 2016; Chukwuma-Orji et al., 2017). Striatocolporites catatumbus has been assigned Early-Middle Miocene in Nigeria (Germeraad et al., 1968). Crassoretitriletes vanraadshooveni is a Miocene marker and has not been reported earlier than Miocene age (Germeraad et al., 1968). Zonocostites ramonae has been assigned Early Miocene to Pleistocene in Nigeria (Germeraad et al., 1968). The of the above recovery mentioned palynomorphs at different intervals in the well is an indication that the stratigraphic interval studied was deposited during the Miocene (particularly Middle to Late Miocene).

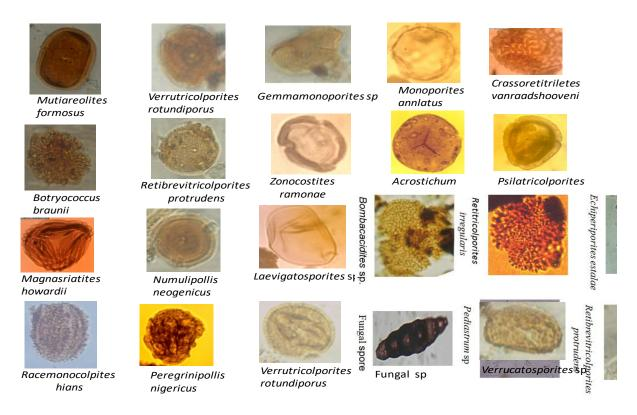


Plate I: Palynomorphs recovered from the studied well onshore Niger Delta (x400)

Paleoclimate

Paleoclimatic changes reflected in the studied wells have been determined from the relative abundance of microfloral elements of the palyno-ecological groups established in the wells. Generally, the palyno-ecological groupings of the palynomorph taxa indicate that the mangrove taxa (257.3%) have highest representation of the total recovery, followed by freshwater taxa (74.9%) and montane taxa (11%). Rainforest swamp and savannah taxa have equal and lowest representation (8.04%) in the well (Fig. 2). Wet, temperate and dry climatic zones have been delineated from the stratigraphic sequence penetrated in the studied well. The wet, temperate and dry climatic zones inferred indicate the fluctuation of the climate and sea level change during the Middle to Late Miocene. The wet climatic highstand/transgressive zone suggests systems tracts, while the dry climatic zone suggests lowstand systems tracts (Adojoh et al., 2015).

Temperate climatic zone: 2179 – 2426, 3386 – 3523

Temperate climatic condition is associated with the increase representation of mangrove pollen and tendency to increased representation of freshwater swamp and open forest vegetation (Morley, 1995; Rull, 2002; Adojoh *et al.*, 2015).

Within the intervals of 2179 - 2426 m, there was a numerical increase in savannah (fungal Pteris spore, sp., *Retibrevitricolporites* protudens, Nummulipollis neogericus) and montane taxa *Monoporites annulatus*, with an observed increase in the wet climate indicator: mangrove taxa (Zonoccostites ramonae, Psilaticolporites crassus and Acrostichum aureum), freshwater taxa (Striatricolporites catatumbus, Sapotaceae, Verrutricosporite rotundiporus Levigatosporites sp., Botryococcus braunii,

Verrucatosporites sp. and *Gemmamonoporites* sp.) and rainforest taxa such as *Pachydermites diederixi* and *Sapotacea* (Fig. 3, Table 2).

Within the interval of 3386 - 3523 m, the following taxa were recorded: Pteris sp., *Retibrevitricolporites* Corvius sp., protudens (savannah taxa), Alnipollinites verus, Podocarpidites sp., Monoporites annulatus (montane taxa), Levigatosporites Botryococcus braunii. sp., Verrucatosporites sp., Verrutricolporites rotundiporus, Striatricolporites catatumbus (freshwater swamp taxa), and mangrove swamp taxa (Zonoccostites ramonae. Psilaticolporites crassus and Acrostichum aureum). Adojoh et al. (2015) and Olaviwola and Bamford (2016) stated that high representation of coastal miospores (mangrove, beach, brackish and rainforest taxa) compared to slightly increaced representation of hinterland miospores and (savannah montane taxa) are characteristics of highstand sediments that were deposited during highstand of the sea level (Highstand Systems Tracts). The abundance of Rhizophora pollen above 40% in sediments indicates a good of representation mangrove swamp. suggesting a temperate/humid tropical lowland climate during the deposition of the interval (Sowunmi, 1981).

A wet condition would have been suggested for these intervals due to the high record and the regular occurrence of mangrove, rainforest and fresh water swamps taxa but for the slight numerical increase in savannah and montane taxa and rare record of Cyperraceaepollis sp., which is a temperate (humid) climate indicator (Dupont and Agwu, 1991; Ola and Adewale, 2014). Therefore, it is inferred that these intervals were probably experiencing a temperate/humid climate during their time of deposition.

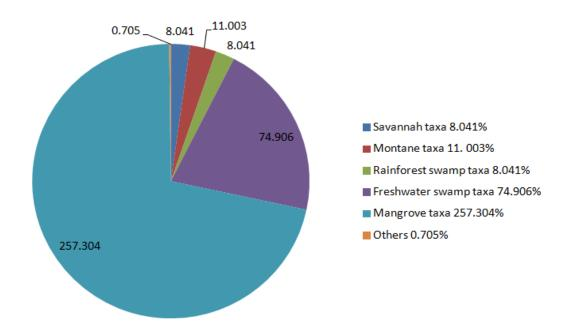


Fig. 2: Palyno-ecological groups of palynomorphs from Ida-4

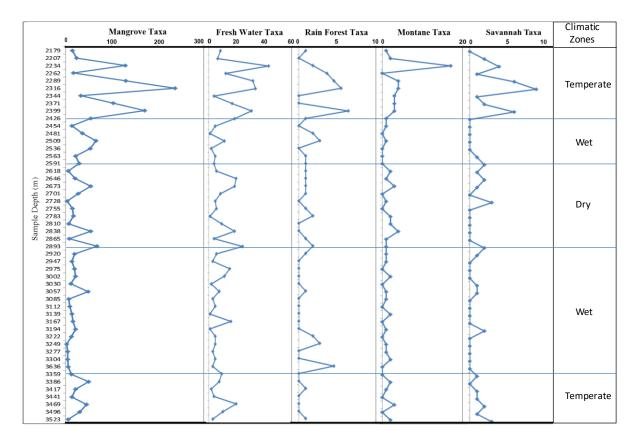


Fig. 3: The abundance (population count) of the palyno-ecological groups and paleoclimatic zones of Ida-4 well

Wet climatic zones: 2426 – 2591, 2893 - 3386

The intervals delineated to have been deposited under wet climatic conditions are

2426 – 2591 m and 2893 – 3386 m (Fig. 3). These intervals show increased and good representation of mangrove taxa (*Zonoccostites ramonae*, *Psilaticolporites*)

Acrostichum crassus and aureum), (Striatricolporites freshwater taxa Levigatosporites catatumbus, sp., Botryococcus braunii, Verrucatosporites sp. and Gemmamonoporites sp.) and rainforest taxa such as Pachydermites diederixi and Sapotacea. This is also supported by none to rare occurrences of montane and savannah taxa within the intervals such as Monoporites annulatus, Corvius sp., Pteris sp., fungal spores and Cyperaceapollis sp. High representation of coastal miospores (mangrove, beach, brackish and rainforest taxa) compared to representation hinterland minimal of miospores (savannah and montane taxa) are characteristics of transgressive sediments that were deposited during sea level rise and wetter climate, while the opposite represents sea level fall and drier climate (Morley, 1995; Ige, 2009; Ige, 2011; Adojoh et al., 2015; Olayiwola and Bamford. 2016). The maximum occurrences of mangrove, rain forest and freshwater taxa are indications that the prevailing climatic conditions supported the flourishing of the mangrove, rain forest and fresh water vegetations. The wet climatic zones of this study agree with that of some previous researchers in the Niger Delta (Durugbo et al., 2010; Ige, 2011; Ola and Adewale, 2014 as well as Bankole et al., 2014). The author utilised high percentage occurrences of mangrove taxa (Zonoccostites ramonae - Rhizophora), fresh water and rainforest taxa to delineate wet climatic zones which were also indication of rise in sea level.

Dry climatic zone: 2591 - 2893

This interval was delineated to have been deposited under dry climatic conditions (Fig. 3). The interval showed minimal occurrences of mangrove, freshwater and rainforest taxa with increased occurrence of savanna and montane taxa such as fungal *Monoporites* annulatus, spores, *Cyperaceapollis* sp and Pteris sp., indicating dry climate and sea level fall. Ige (2011) equally used low representation of mangrove taxa (Rhizophora), fresh water and rain forest taxa and high representation savanna and montane taxa to delineate dry climatic zones. Other workers that have utilized this approach include Durugbo *et al.* (2010) and Bankole *et al.* (2014).

Conclusion

Ditch cutting samples from Ida-4 well were analysed for palynomorph content. The analysis yielded moderately rich, diverse, and well-preserved pollen and spores. The studied sediments are of Middle to late Miocene age based on the recovery of Zonocostites ramonae, *Multiareolites* formosus, Peregrinipollis nigericus and *Crassoretitriletes* vanraadshoveni Verrutricolporites rotundiporus, *Racemonocolpites* hians and Magnastriatites howardi. The ecological groupings of the recovered palynomorph taxa revealed that the studied intervals were deposited under alternation of temperate, wet and dry paleoclimatic conditions. The temperate and wet climatic zones indicated good representation of coastal miospore and minimal hintherland miospores. The dry climatic zone showed little increase in the population of hintherland miospores and reduced occurrence of coastal palynomorph taxa. The temperate and wet climatic zones were indications of relative sea level rise (Highstand and Transgressive Systems Tracts) while the dry climatic zone represented fall in sea level (Lowstand System Tract) during the deposition of the sediments.

References

- Adebayo, O. F. & Ojo, A. O. (2014).
 - Miocene-Pliocene Vegetation and Climate Dynamics of the Niger Delta Basin Based on Palynological Signatures. *Journal of Environment and Earth Science*, Vol. 4, 58-67.

Adojoh, O.; Lucas, F. A. & Dada, S. (2015). Palynocycles, Palaeoecology and Systems Tracts Concepts: A Case Study from the Miocene Okan-1 Well, Niger Delta

Basin, Nigeria. *Applied Ecology and Environmental Sciences*, Vol. 3, 66-74. doi: 10.12691/aees-3-3-1

- Ajaegwu, N. E.; Odoh, B. I.; Akpunonu, E.
 O.; Obiadi, I. I. & Anakwuba, E.K.
 (2012). Late Miocene to Early Pliocene Palynostratigraphy and Palaeoenvironments of ANE-1 Well, Eastern Niger Delta, *Nigeria Journal of Mining and Geology*, Vol. 48, 31-43.
- Arua, I., (1986). Paleoenvironment of Eocene deposits in the Afikpo syncline, southern Nigeria. Journal of African Earth Sciences, Vol. 5, 279-284.
- Avbovbo, A.A., (1978). Tertiary lithostratigraphy of the Niger Delta. *American Association of Petroleum Geologists Bulletin*, Vol. 62, 295-306.
- Bankole, S. I. (2010). Palynology and stratigraphy of three deep wells in the Neogene Agbada Formation, Niger Delta, Nigeria. Implications for petroleum exploration and paleoecology, PhD thesis, der Technischen Universität Berlin, 1-190.
- Bankole, S. I.; Schrank, E. & Osterloff, P.
 L. (2014). Palynostratigraphy, palaeoclimates and palaeodepositional environments of the Miocene aged Agbada
 Formation in the Niger Delta, Nigeria. *Journal of African Earth Sciences*, 95, 41-62.
- Bustin, R. M. (1988). Sedimentology and characteristics of dispersed organic matter in Tertiary Niger Delta: Origin of source rocks in a deltaic environment, *American Association* of Petroleum Geologists Bulletin, Vol. 72, 277-298.
- Chukwuma-Orji, J. N.; Okosun, E. A.; Goro, I. A. and Waziri, S. H. (2017). Palynofacies, sedimentology and palaeoenvironment evidenced by studies on IDA-6 well, Niger Delta,

Nigeria. Paleoecology of Africa, 34(6), 87-105.

- Doust, H. & Omatsola, E. (1990). Niger Delta divergent/passive margin basins, American Association of Petroleum Geologists Memoir, Vol. 48, 201-238.
- Dupont, L. M. & Agwu, C. O. C. (1991). Environmental Control of Pollen Grain Distribution Patterns in the Gulf of Guinea and Offshore NW-Africa. *Geologische Rundschau*, 80, 567-589.
- Durugbo, E. U. & Aroyewun, R. F. (2012). Palynology and Paleoenvironments of the Upper Araromi Formation, Dahomey Basin, Nigeria. *Asian Journal of Earth Sciences*, Vol. 5, 50-62. doi: 10.3923/ajes.2012.50.62
- Durugbo, E. U.; Ogundipe, O. T. & Ulu, O. K. (2010). Palynological evidence of Pliocene-Pleistocene climatic variations from the western Niger delta, Nigeria. *International Journal* of Botany, 6, 351-370.
- Durugbo, E. U. & Uzodimma, E. (2013). Effects of lithology on palynomorph abundance in wells X1 and X2 from the Western Niger Delta, Nigeria. International Journal of Geology, Earth and Environmental Sciences, Vol. 3, 170-179.
- Germeraad J. J.; Hopping, G. A. & Muller, J. (1968). Palynology of Tertiary sediments from tropical areas. *Review of Paleobotany and Palynology*, Vol. 6, 189-348. doi: 10.1016/0034-6667(68)90051-1.
- Ghazoul, J. (2012), The challenge of inferring palaeoclimates from extant plant distributions: An example from Dipterocarpus. *Review of Palaeobotany and Palynology*, Vol. 173, 80-81.
- Ige, O. E. (2009). A Late Tertiary Pollen record from Niger Delta, Nigeria, *International Journal of Botany*, Vol. 5, 203-215. doi: 10.3923/ijb.2009.203.215.

- Ige, O. E. (2011). Vegetation and climatic history of the Late Tertiary Niger Delta, Nigeria, based on pollen record. *ResearchJournal of Botany*, Vol. 6, 21-30. doi:10.3923/rjb.2011.20.30
- Ige, O. E.; Datta, K.; Sahai, K. & Rawat, K. K. (2011). Palynological Studies of Sediments from North Chioma-3 Well, Niger Delta and its Palaeoenvironmental Interpretations. American Journal of Applied Sciences, Vol. 8, 1249-1257.
- Itiowe, K. & Lucas, F.A. (2020) Palynological zonation and paleoclimatic condition of the sediments penetrated by Ash-3 well in the greater Ughelli Depobelt, Niger Delta Basin, Scientia Africana, An International Journal of Pure and Applied Sciences, Vol. 19, 37-48.
- Jan du Che[^]ne, R.; Onyike, M. S. & Sowumi, M.A. (1978). Some new Eocene pollen of the Ogwashi-Asaba Formation, Southeastern Nigeria. *Revista de Espanol Micropaleontologie*, Vol. 10, 285-322.
- Morley, R. J., (1995). Tertiary stratigraphic palynology in Southeast Asia: Current statue and new directions. *Geological Society Malaysia Bulletin.* 1-36.
- Morley, R. J. (1997). Offshore Niger Delta palynological zonation, prepared for the Niger Delta Stratigraphic Commission, *Palynova*, Vol. 1, 1-6.
- Morley, R. J. & Richards, K. (1993).
 Gramineae cuticle: a key indicator of Late Cenozoic climatic change in the Niger Delta. *Review of Palaeobotany and Palynology*, Vol. 77, 119-127.
- Mosbrugger, V. & Utescher, T. (1997). The coexistence approach — a method for quantitative reconstructions of tertiary terrestrial palaeoclimate data using plant

fossils.*Palaeogeography*, *Palaeoclimatology*, *Palaeoecology*, *134*, 61 -86.

- Oboh-Ikuenobe, F. E.; Obi, C. G. & Jaramillo, C. A. (2005). Lithofacies, palynofacies, and sequence stratigraphy of Palaeogene strata in southeastern Nigeria *Journal of African Earth Sciences*, Vol. 41, 79-101.
- Ogbahon, O. A. (2019). Palynological Study of OSE 1 Well in Offshore Niger Delta Basin: Implications for Age, Paleoclimate and Depositional Paleoenvironment. *International Journal of Geosciences*, Vol. 10, 860-883.
- Ogbahon, O. A.; Fola-Dara, A. O. & Enweliku, D. S. (2019). Palynostratigraphy, Paleoclimate and Paleoenvironment of a Segment of GBO-04 Well, Onshore Western Niger Delta Basin, Nigeria. Journal of Geology & Geophysics, Vol. 8, 1-12.
- Ojo, A. O. & Adebayo, O. F. (2012). Palynostratigraphy and paleoecology of chev-1 well, southwestern Niger delta basin, Nigeria. *Elixir Geoscience*, Vol. 43, 6982-6986.
- Okeke K. K. & Umeji O. P. (2016). Palynostratigraphy, palynofacies and palaeoenvironment of deposition of Selandian to Aquitanian sediments, southeastern Nigeria. Journal of African Earth Sciences, Vol. 120, 102-124.
- Okosun, E. A. & Osterloff, P. (2014). Ostracod, Diatom and Radiolarian Biostratigraphy of the Niger Delta, Nigeria, *Earth Science Research*, Vol. 3, 72-93
- Ola, P. S & Adewale, B. K. (2014). Palynostratigraphy and Paleoclimate of the Sequences Penetrated by Meren 31 Side Tract-2 Well, Offshore Niger Delta, *International Journal of Geosciences*, Vol. 5, 1206-1218.

Olayiwola, M. A. & Bamford, M. K.

- (2016). Petroleum of the Deep: Palynological proxies for palaeoenvironment of deep offshore upper Miocene-Pliocene sediments from Niger Delta, Nigeria *Palaeontologia Africana*, Vol. 50, 31-47.
- Poumot, C. (1989). Palynological evidence for eustatic events in the tropical Neogene. Bulletin Centres Recherche Exploration-Production d'Elf-Aquitaine Vol. 13, 437-453.
- Reijers, T.J.A. (2011). Stratigraphy and sedimentology of the Niger Delta. *Geologos*, Vol. 17, 133-162, doi: 10.2478/v10118-011-0008-3
- Reijers, T. J. A.; Petters, S. W. & Nwajide, C. S. (1996). The Niger Delta Basin, sedimentary geology and sequence stratigraphy. In: Reijers, T. J. A. (Ed.) Selected chapters on geology Warri: SPDC Corporate Reprographic Services, 100-117.
- Reyment, R.A. (1965). Aspects of the Geology of Nigeria. University of Ibadan Press, Nigeria.
- Rull, V., (2002). Holocene global warming and the origin of the Neotropical Gran Sabana in the Venezuelan Guayana. *Journal of Biogeography*, Vol. 34, 279-288.
- Short, K. C. & Stauble, A. J. (1967). Outline of the geology of Niger Delta, American Association of Petroleum Geologists Bulletin, Vol. 51, 761-779.
- Sowunmi, M.A. (1981) Aspects of Late Quaternary Vegetational Changes in West Africa. Journal of Biogeography, Vol. 8, 457-474. http://dx.doi.org/10.2307/2844565
- Sowunmi, M. A. (1987). Palynological studies in the Niger delta. In: The Early history of the Niger delta, UK. 29-59.
- Van der Hammen, T. (1957). Climatic periodicity and evolution of South American Maastrichtian and

Tertiary floras. *Boleti 'n Geolo 'gico*. Vol. 5, 49-91.

- Weber, K. J. 1971, Sedimentological aspects of oil fields in the Niger Delta, *Geologie en Mijnbouw*, Vol. 50, 559 -576.
- Weber, K. J. & Dankoru. E. M. (1975).
 Petroleum geology of Niger Delta. In Proceedings of the 9th annual conference on world petroleum congress (Tokyo: London Applied publishers' Ltd), 2, 209-221.
- Whiteman, A. J. (1982). Nigeria its petroleum geology, resources and potential Vols. 1 and 2. London: Graham and Trotman, ltd., 176 -238.